Trails For All (TFA) Meeting Minutes February 8, 2022, 5:30 pm, Monthly Board Meeting In-Person Meeting and via Zoom Board Approved: March 8, 2022

a) Board Members Present

Paul Parsons (PP) Janet Smith (JS) Chuck Ziehr (CZ) Herb Kober (HK)

John Anderson (JA)

b) Board Members Absent

Andrew Todd Kate Vickery

c) Others Present

Megan Lynch, Bill Keene, Karen Foley, Rob Bidner

<u>Secretary Note</u>: President PP scheduled this meeting in person in the San Isabel Land Protection Trust conference room and via Zoom.

Consent Agenda:

- 1. Approval of Minutes (Chuck)
- 2. Approval of Treasurer's Report (Herb)

JS moved and HK seconded that the consent agenda be approved; it passed unanimously.

Reports, Discussion, Decisions:

1. Spirit Campaign Update (PP)

Donations designated to TfA were over \$4,300 and with the match from the Wet Mountain Valley Community Foundation totaled \$5,215.

2. Proposed Budget for 2022 (HK)

TfA Treasurer (HK) presented a proposed budget for 2022 (see below).

(1,512.00) (1,550.00) (1,573.00) (1,600.00)

Trails For All

Budget - 2022 (updated 1/20/22)	12/31/2020		12/31/2021			
Account Description	2020 Actual	2021 Budget	2021 Actual	2022 Budget	2022 Actual	Comments
Direct Public Support - Individual Contributions	973.00	1,000.00	465.00	500.00		Expecting a similar contribution level for 2022
Direct Public Support - Corporate Contributions	1,070.23	1,600.00	462.14	500.00		Expecting a similar contribution level for 2022, basically includes JA match, Amazon and Salesforce
Direct Public Support - Spirit Campaign	4,905.16	4,000.00	5,032.24	6,000.00		Estimating an increase based on Paul's comment during last board meeting
Direct Public Support - Event Generated		-		-		
roduct Sales	804.22	3,850.00	7,157.26	8,500.00		3500 clothing, 5000 hiking guides
irants	7,500.00	7,500.00	7,500.00	7,500.00	7,500.00	** Rolled over the 2021 \$7500 SEEK grant (Tom and Taurin Dimler).
otal Income	15,252.61	17,950.00	20,616.64	23,000.00	7,500.00	
lank Service Charge	(65.37)	(65.00)	(24.00)	-		Np longer applicable
nsurance		. ,				Estimating similar amount.

event/Outreach	(79.00)	(300.00)		(300.00)		
Grant Support/Matching	()	(500.00)		(500.00)		
iquipment		(700.00)		(500.00)		
Operating Supplies	(40.70)	(100.00)		(100.00)		
raining/Tuition/Event Registration		-	(135.00)	(300.00)		
ravel Expenses		-		-		
EEK Support	(7,500.00)	(7,500.00)		(7,500.00)		** 2021 dollars moved to 2022 - see Grants income above.
rail development expense		(500.00)		(2,000.00)		
Veb Hosting Fee	(156.00)	(160.00)	(156.00)	_		Estimating a slight increase.
Veb Registration			(23.98)	(25.00)		
Veb Development/Maintenance			(1,200.00)	(1,200.00)		Flipcause
/lailchimp/Flipcause		(180.00)	() ====	(180.00)		
tate Fees	(20.00)	(20.00)	(20.00)	(20.00)		
O Box Rental/Postage			(98.51)	(74.00)		
rinting/Shirts/Collateral	(1,461.65)	(2,250.00)	(3,923.07)	(5,200.00)		2700 clothing, 2500 hiking guide
Advertising		(200.00)	(400.00)	(400.00)		
otal Expenses	(10,834.72)	(14,025.00)	(7,553.56)	(19,899.00)	-	
let Cash	4,417.89	3,925.00	13,063.08	3,101.00	7,500.00	
	.,	Projected net	Actual net	Projected net	•	
		EOY 2021	YTD 2021	EOY 2021	YTD 2021	

JA moved that the proposed budget be approved; the motion was seconded by CZ; it was adopted unanimously.

3. Hiking Trail Guide Sub-Committee Report (HK)

HK overviewed the results of the online survey and the general thoughts of the sub-committee regarding the future of revisions for the Hiking Trail Guide (see "Trails for All Hiking Guide Steering Committee Meeting Summary – January 19, 2022" attached below). JS moved and JA seconded a motion to give a "vote of confidence" to the subcommittee moving forward as indicated in the report, particularly with the preliminary plan to develop a new edition in 2023 and to develop single sheet guides to new individual trails as these summaries become available prior to the new edition. The motion passed unanimously.

4. NCCC (National Civilian Community Corps) Application

It was agreed that a small core group would meet to draft the full, formal application initially based on the information contained in the concept proposal and expanded as needed. The group will include Rob Bidner, Karen Foley, Herb Kober, Paul Parsons, and John Anderson. The first meeting of the group will be Tuesday, February 15, 2022 in the SILPT conference room.

Next Meeting: Tuesday, March 8, 2022 at 5:30 pm MT in-person at SILPT and via Zoom.

Adjournment: PP adjourned the meeting about 7:00 p.m.

Minutes prepared by:

Trails for All Hiking Guide Steering Committee Meeting Summary – January 19, 2022

Participants – Herb Kober (HK), Janet Smith (JS), Andrew Todd (AT), Shelly Larson (SL), Tom Dimler (ToD), Taurin Dimler (TaD)

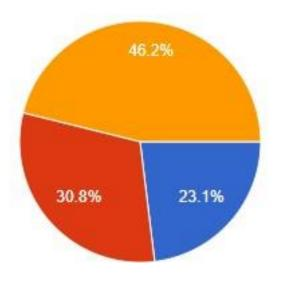
Meeting Process – Basically, the results of the survey were presented an discussed. Comments/suggestions were noted (see following pages of survey results with annotations)

Committee Recommendations

- Wait until 2023 to publish next edition of the hiking guide, with the intent that thenext edition will be done in a publishing software, such as Adobe InDesign. Size will likely be reduced, and text will be in a more columnar format. The next editionwill include the addition of (minimally) the priority tails identified on pages 10 and 11, as well as edits/enhancements to trail summaries in the first edition.
- 2. For 2022, focus on writing trail summaries for additional trails as prioritized by thecommittee from survey information (see next page). These summaries will be written in a two page format so they can fit on the front/back of a single sheet. These new summaries will be given free of charge to anyone who purchases a copy of edition 1 of the hiking guide. Customers who do not need the whole guidecan purchase (\$1, \$1.50, suggest donation???) a copy of these new trail summaries.
- 3. Similarly, develop single sheet copies of existing trail summaries that are available at All the Range that also can be purchased (\$1, \$1.50, suggest donation???) by customers who do not need a full copy of the hiking guide maybe they are in town for a quick day hike, or just don't see themselves coming back to the valley...Develop the summaries first for the most common hikes -Lake of the Clouds, Venable, Comanche, South Colony, Horn Creek, then perhaps eventually offering all hikes as individual sheets.

Describe your familiarity with the Hiking Guide. If you are not at all familiar with the guide, please do not fill out the survey.

13 responses



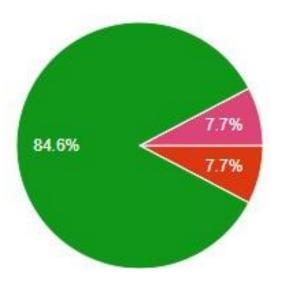
- I have used it for, or read about, a couple of hikes.
- I have used it for, or read about, many of the hikes documented in the guide.
- I am very familiar with it, and could easily explain it to others who wish to learn how to use it.

Committee Comments/Outcomes

No specific outcomes relating to this survey question

Select the MOST useful (with useful meaning it enables you to get the most out of your hike safely and informationally) attribute of the Hiking Guide.

13 responses



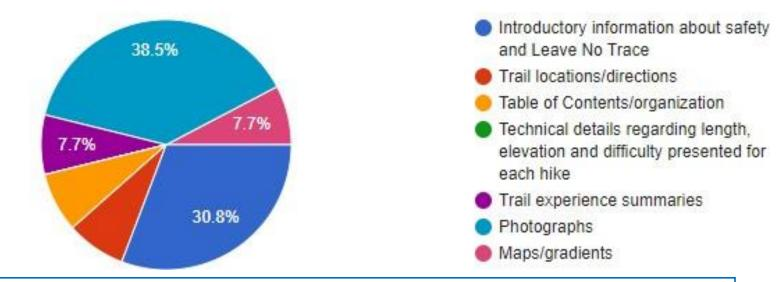
- Introductory information about safety and Leave No Trace
- Trail locations/directions
- Table of Contents/organization
- Technical details regarding length, elevation and difficulty presented for each hike
- Trail experience summaries
- Photographs
- Maps/gradients

Committee Comments/Outcomes

This information basically confirmed our perceived need that technical details shouldinclude more than just distance and vertical gain.

Select the LEAST useful (with useful meaning it enables you to get the most out of your hike safely and informationally) attribute of the Hiking Guide.

13 responses

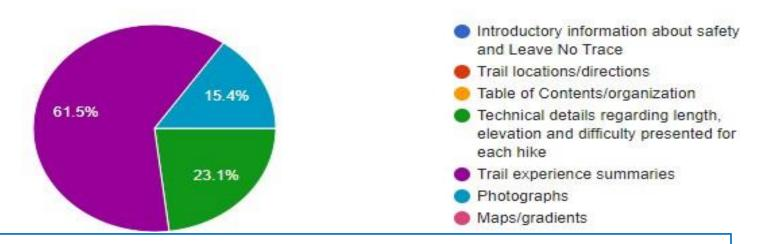


Committee Comments/Outcomes

While photographs are perceived as a significant 'least useful" item, they are also perceived as one of the "most gratifying" items (next page). TD suggested that in thefuture we could gather more photos of trail specific items, perhaps relating to condition, obstacles, creek crossings, etc...

Select the MOST gratifying (with gratifying meaning it helps you to feel enthusiastic about the hike whether you are researching, preparing to go or out on the trail) attribute of the Hiking Guide.

13 responses

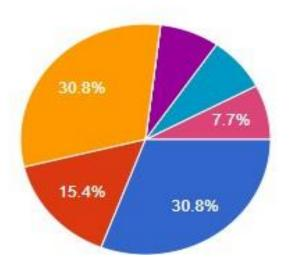


Committee Comments/Outcomes

Again not much surprise here in terms of what readers find most gratifying. This is confirmed in the comments of the survey, and generally just general feedback from customers whether in casual conversations or customer interactions at ATR. AT and JSalso suggested looking for opportunities for even more elaboration in our text especially when it comes to difficult pitches or vague routing, which will enhance thetechnical understanding of the route. AT also suggested adding historical anecdotes if applicable/available.

Select the LEAST gratifying (with gratifying meaning it helps you to feel enthusiastic about the hike whether you are researching, preparing to go or out on the trail) attribute of the Hiking Guide.

13 responses



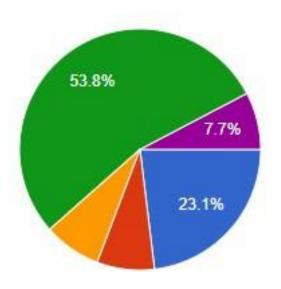
- Introductory information about safety and Leave No Trace
- Trail locations/directions
- Table of Contents/organization
- Technical details regarding length, elevation and difficulty presented for each hike
- Trail experience summaries
- Photographs
- Maps/gradients

Committee Comments/Outcomes

No specific outcomes relating to this survey question

What aspect of the Hiking Guide MOST urgently requires modification?

13 responses



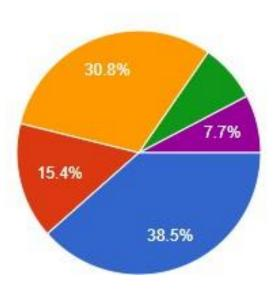
- Format reduce size to more of a pocket guide.
- Format reorganize the order of the hikes and/or the content of information
- Photographs add photos for hikes that do not have any.
- Additional Hikes add more Sangre de Cristo hikes.
- Additional Hikes add more Wet Mountain hikes.

Committee Comments/Outcomes

ToD/TaD/SL feel the size is important and suggest a smaller format for the next edition. SL/JS felt with smaller font and columnar design we could get to a similar sizeas the common guides currently available. ToD recommended that all summaries include a "last source of water" designation. AT emphasized that our guide needs to include the "off the beaten path" hikes, and also suggested resurrecting our write-uptemplate and the accountability list for who is working on which write-up.

What aspect of the Hiking Guide LEAST urgently requires modification?

13 responses



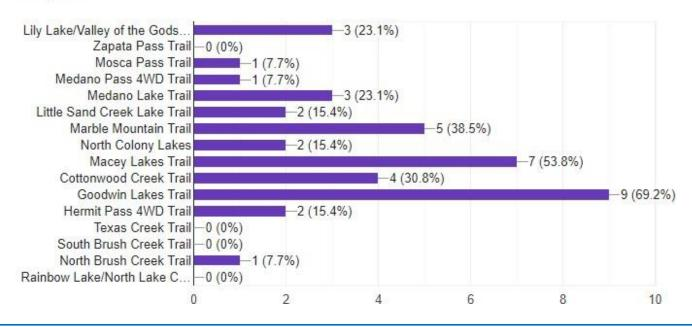
- Format reduce size to more of a pocket guide.
- Format reorganize the order of the hikes and/or the content of information...
- Photographs add photos for hikes that do not have any.
- Additional Hikes add more Sangre de Cristo hikes.
- Additional Hikes add more Wet Mountain hikes.

Committee Comments/Outcomes

While format size is not high on the list for needing modification, the group agrees that it is important to do if the next edition requires significant modifications, which it will.

Please select UP TO THREE Sangre de Cristo trails (listed from the south) for addition to the next edition of the Hiking Guide. The trail names you select should come to you quickly because they were obvious (to you) omissions in the first issue of the Hiking Guide.

13 responses



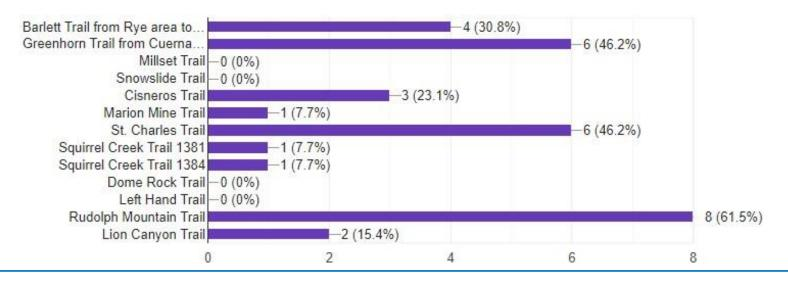
Committee Comments/Outcomes

Priority SdC trails for the group to focus on;

- 1. Goodwin Lakes (HK)
- 2. Macey Lakes (TBD)
- 3. Marble Mountain (TBD)
- 4. Lily Lake (TBD)
- 5. Medano Lake (TBD)

Please select UP TO THREE Wet Mountain trails (listed from the south) for addition to the next edition of the Hiking Guide. The trail names you select should come to you quickly because they were obvious (to you) omissions in the first issue of the Hiking Guide.

13 responses



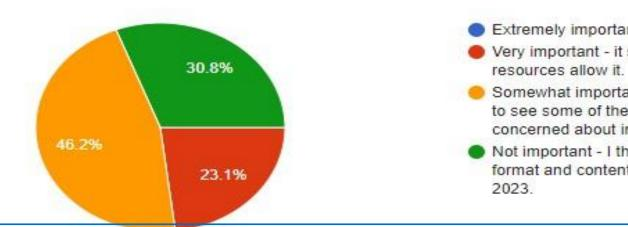
Committee Comments/Outcomes

Priority Wet Mountain trails for the group to focus on;

- 1. Rudolph Mountain Trail (TBD, when we have a trail to document!) #1327, 3.5miles one way, 2570' vertical
- Greenhorn Trail from Cuerna Verde Park (TBD) #1316, 8.5 miles one way from the Rye area, 4600' vertical
- 3. St. Charles Trail (TBD) #1326, 9.3 miles one way point to point, 2800' up, 2700'down
- 4. Bartlett Trail from Rye (TBD) #1310, 10.7 miles one way, 3700' vertical from theRye area (this includes the Bartlett Around Greenhorn trail we already have documented in the guide)



13 responses



Committee Comments/Outcomes

Group consensus is 2023 is fine. The group discussed the concept of putting our new documentation into a single sheet focus so we can make these available to new and old buyers of the hiking guide during 2022. The format would be simple, and likely not include photos. AT suggested including TfA logo and donate info. ToD and AT suggest not publicizing North Colony very much. SL introduced the concept of a "hike of the month" communicated in our newsletter/Facebook. ToD and AT spoke about possibly including the Rito Alto Four Pass Loop inthe guide – for more info see https://fastestknowntime.com/route/rito-alto-four-pass-loop-co.

ToD/TaD comment after the meeting — "Taurin and I were thinking at least a couple of bucks forthe sheets regardless if they have the guide or not to be able to recoup some monies for the production. It would be available in the new guide but also available for individuals in the futureas well."



Treasurer's Report, January 2022

Dear Board,

January expenses were limited to postage charges for online hiking guide orders, and we had \$75.00 in income from online Hiking Guide Sales in December and January (transferred over in January).

Beginning Balance -	20795.85
Income -	75.00
Expenses -	3.36
Ending Balance -	20867.49

Treasurer Action Items in January

<u>Hiking Guides</u> – All the Range has a few hiking guides in stock, and I have 7 in reserve.

Attached for your review are the following documents;

- TFA 2022 Budget Summary
- TFA January 2022 Balance Sheet
- TFA January 2022 P/L Statement
- TFA January 2022 Bank Statement

Please let me know if you have any questions or comments.

Regards,

Herb Kober

Treasurer, Trails For All



2021 Budget Status

The dollar amounts shown for 2021 actual are accurate relative to our books.

I rails For All					
Budget-2022 (updated 2/3/22)	12/31/2020	12/31/2021			
Account Description	2020 Actual	2021 Actual	2022 Budget	2022 Actual	Comments
Direct Public Support - Individual Contributions	973.00	465.00	200,005		Epocing asimilar contribution lovel for 2022
Direct Public Support - Corporate Contributions	1,070.23	462.14	900.005		Expecting a similar contribution level for 2022, basically includes A match, Amazon and Salesforce
Direct Public Support - Spirit Campaign	4,905.16	5,032.24	6,000.00		Estimating an increase based on Paul's comment during last board meeting
Direct Public Support - Event Generated					
Product Sales	804.22	7,157.26	8,500.00		300 doming, 5000 hilling guides
Grants	7,500.00	7,500.00	7,500.00	7,500.00	* Rolled over the 2021 \$7300 SER, grant (Tom and Taurin Dimlor).
Total Income	15,252.61	20,616.64		7,500.00	
Bank Service Charge	(65.37)	(24.00)			Np longer applicable
hsurance	(1,512.00)	(1)	(1,600.00)		Et maing similar amount.
Brent/Outreach	(00.67)		(300.00)		
Grant Support/Matching			(500.00)		
Equipment			(500.00)		
Operating Supplies	(40.70)		(100.00)		
Training/Tuition/Event Registration		(135.00)	(300.005)		
Travel Expenses			•		
SEEK Support	(7,500.00		(7,500.00)		* XXX delat moved to XXXX see Grants in conclude.
Trail development expense			(2,000.00)		
Web Hosting Ree	(0.951)	(156.00)	•		Eliman and a second
Web Registration		(23.98)	(25.00)		
Web Deve lopment/Maintenance		(1,200.00)	(1,200.00)		Apace
Maichimp/Ripcause			(180.00)		
Sate Fees	[20.00]	(20.00)	(20.00)		
PO Box Rental/Postage		[9851]			
Printing/Shirts/Collateral	(1,461.65)	(3,923.07)	(5,200.00)		ZOO doming, ZOO hilling guide
Moerising		(400.00)	(400.00)		
Tota Expenses	(10,834.72)	(7,553.56)	(19,899.00)	•	
Net Cash	4417.89	13,063.08	3,101.00	7,500.00	
		Actual net	Projected net	Actualnet	
		VTD 2024	FUL YOU	VTD 7074	





Trails For All

As of Jan 31, 2022

ACCOUNTS	Jan 31, 2022
Assets	
Total Cash and Bank	\$20,867.49
Total Other Current Assets	\$0.00
Total Long-term Assets	\$0.00
Total Assets	\$20,867.49
Liabilities	
Total Current Liabilities	\$0.00
Total Long-term Liabilities	\$0.00
Total Liabilities	\$0.00
Equity	
Total Other Equity	\$0.00
Total Retained Earnings	\$20,867.49
Total Equity	\$20,867.49





Trails For All

Date Range: Jan 01, 2022 to Jan 31, 2022

ACCOUNTS	Jan 01, 2022 to Jan 31, 2022
Income	
Sales	\$75.00
Total Income	\$75.00
Total Cost of Goods Sold	\$0.00
Gross Profit As a percentage of Total Income	\$75.00 100.00%
Operating Expenses	
Postage & Delivery	\$3.36
Total Operating Expenses	\$3.36
Net Profit As a percentage of Total Income	\$71.64 95.52%



Bank Statement - January 2022



PO Box 2850 Edmond, OK 73083

RETURN SERVICE REQUESTED

TRAILS FOR ALL PO BOX 1063 WESTCLIFFE CO 81252-1063

Statement Ending 01/31/2022

Managing Your Accounts

Address IIII

8 Bassick Place

Westcliffe, CO 81252

Branch Number 719-783-2030

Customer Service 1-866-262-2657 405-341-8222 or

Online

kirkpatrickbank.com

Telephone Banking

405-341-3330 or 1-866-652-2657

Summary	of A	Accounts
---------	------	----------

Ending Balance Account Type **Account Number** SIMPLY FREE BUSINESS CHECKING XXXXXXXX2900 \$20,867.49

SIMPLY FREE BUSINESS CHECKING-XXXXXXXX2900

Account Summary

Date Description Amount 01/01/2022 **Beginning Balance** \$20,795.85 1 Credit(s) This Period \$75.00 1 Debit(s) This Period \$3.36 01/31/2022 **Ending Balance** \$20,867.49

*PLEASE EXAMINE STATEMENT AT ONCE. IF NO ERROR IS REPORTED WITHIN 30 DAYS, THE ACCOUNT WILL BE CONSIDERED CORRECT. *IN CASE OF ERRORS OR QUESTIONS CONCERNING ELECTRONIC TRANSACTIONS, PLEASE TELEPHONE OR WRITE US AT THE ABOVE ADDRESS.

Electronic Credits

Date	Description	Amount
01/11/2022	PAYMENTS FLIPCAUSE INC NTE* FLIPCAUSE TRANSFER\	\$75.00
		A STATE OF THE STA
Flectronic	Debits	

Date

Description Amount XX9278 PURCHASE* USPS PO 07954007 WESTCLIFFE CO 40076997 216537 01/06/2022 \$3.36

Daily Balances

Date	Amount	Date	Amount
01/06/2022	\$20,792.49	01/11/2022	\$20,867.49

Overdraft and Returned Item Fees

	Total for this period	Total year-to-date	Previous year-to-date
Total Overdraft Fees	\$0.00	\$0.00	\$0.00
Total Returned Item Fees	\$0.00	\$0.00	\$0.00



Bank Activity Receipts – January 2022

From Flipcause Hiking Guide sales

1/11/2022 - \$75.00 **

** - these transactions did not show images online

All electronic debits shown on statement made with debit card